



Nomination Supporting Document for Outstanding Local Streets & Roads Project Awards Program 2023



Project Description: The project scope includes concrete corner curb extensions, or "bulbouts" to shorten pedestrian crossing distances, slow the path of vehicles turning right, and create more sidewalk space.

Complete Streets Scope: greening, lighting, site furnishing, placemaking, decorative crosswalks

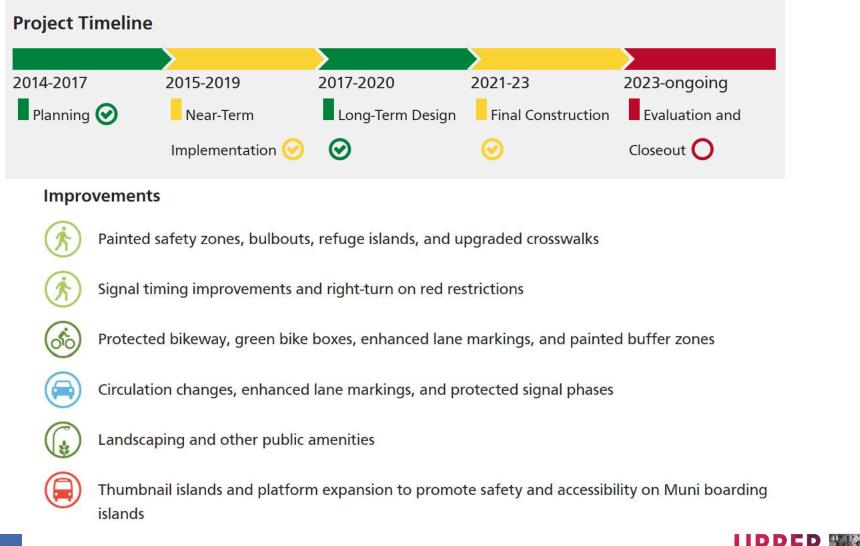




Project Status: Substantial Completion Reached in Spring 2023



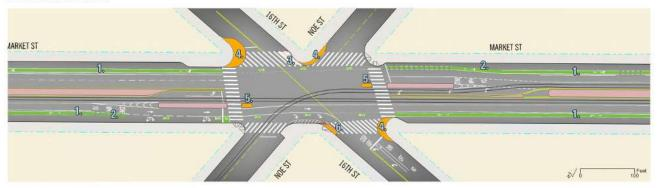
Project Timeline and Improvements



CORRIDOR SAFETY



MARKET AT NOE/16TH



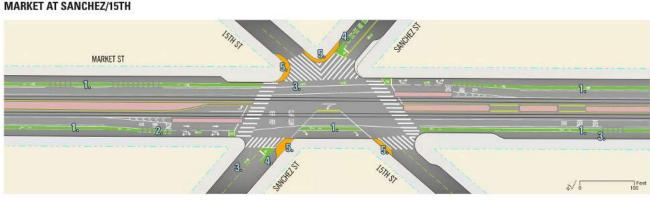
PROPOSED CHANGES

Improved Roadway Striping and Markings

- 1. Add green paint to existing bike lane
- 2. Reduce door zone hazard for bike lane (restricts parking)
- 3. Existing painted safety zone, to remain

Sidewalk and Concrete Improvements

- 4. Concrete curb extension
- 5. Boarding island thumbnail island
- 6. Reconstructed curb extension and curb ramp (fixes improperly constructed curb extension)



PROPOSED CHANGES

Improved Roadway Striping and Markings

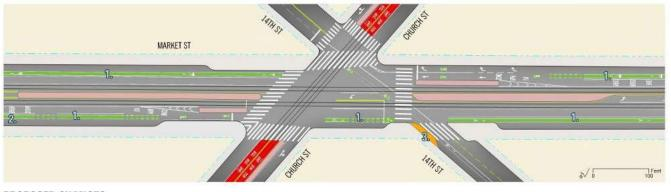
- 1. Add green paint to existing bike lane
- 2. Reduce door zone hazard for bike lane (restricts parking)
- 3. Improve sight distance for Walgreen's driveway (restricts
- parking)
- 4. Green bike box with lead-in bike lane

Sidewalk and Concrete Improvements

5. Concrete curb extension



MARKET AT CHURCH/14TH

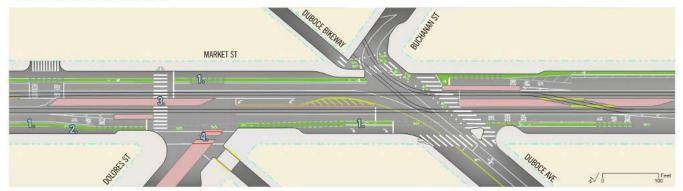


PROPOSED CHANGES

Improved Roadway Striping and Markings

- 1. Add green paint to existing bike lane
- 2. Improve sight distance for Walgreen's driveway (restricts parking)
- Sidewalk and Concrete Improvements
- 3. Concrete curb extension

MARKET AT DUBOCE/BUCHANAN



PROPOSED CHANGES

Improved Roadway Striping and Markings

- 1. Add green paint to existing bike lane
- 2. Reduce door zone hazard for bike lane (restricts parking)

Sidewalk and Concrete Improvements

- 3. Realign/straighten crosswalk and reconstruct curb ramps
- 4. Reconstruct Dolores Street median island for improved accessibility







PROPOSED CHANGES

Improved Roadway Striping and Markings

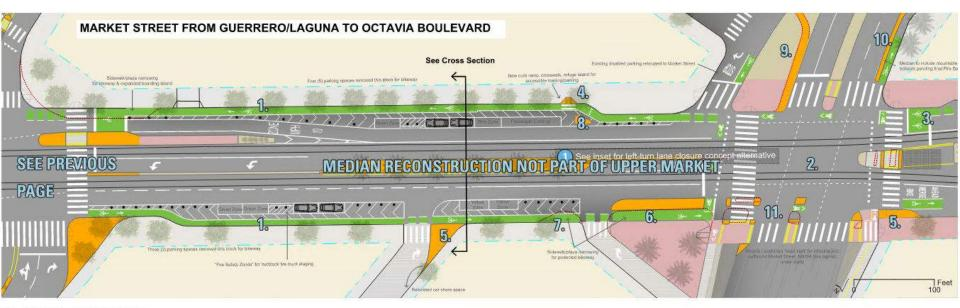
- 1. Parking-protected Bike Lane
- 2. Add green paint to existing bike lane
- 3. Intersection wayfinding markings

Sidewalk and Concrete Improvements

- 4. New curb ramp for accessibility to parking-protected bike lane loading/buffer zone
- 5. Concrete curb extension
- 6. Extend concrete median on Guerrero Street
- 7. Expand Muni boarding island
- 8. Reduce sidewalk width/cut back curb edge\
- 9. Mountable concrete island cycletrack entryway
- 10. Reconfigure pedestrian island at Laguna/Hermann







PROPOSED CHANGES

Improved Roadway Striping and Markings

- 1. Parking-protected Bike Lane
- 2. Intersection wayfinding markings
- 3. Green bike box

Sidewalk and Concrete Improvements

- 4. New curb ramp for accessibility to parking-protected bike lane loading/ buffer zone
- 5. Concrete curb extension
- 6. Reduce Plaza size, bike channel w/ large protection island
- 7. Reduce sidewalk width/cut back curb bulb-out edge
- 8. Mountable concrete island cycletrack entryway
- 9. Fill in bike channel through Octavia median
- 10. Mountable median to protect bike lane on NB Octavia frontage rd
- 11. Octavia/Market intersection reconfiguration new pedestrian islands





Special Elements



Rainbow Honor Walk Plaque



Copenhagen Style Bicyclist Footrest



Palm Tree Uplighting






Special Elements



Cobblestone median installation



Paver median installation with granite curbs





Special Elements



New tree installation and banner/flag for civic pride



Custom bike racks



Pedestrian bulb-out with 'Path of Gold' light fixture upgrades and brick paver boarder



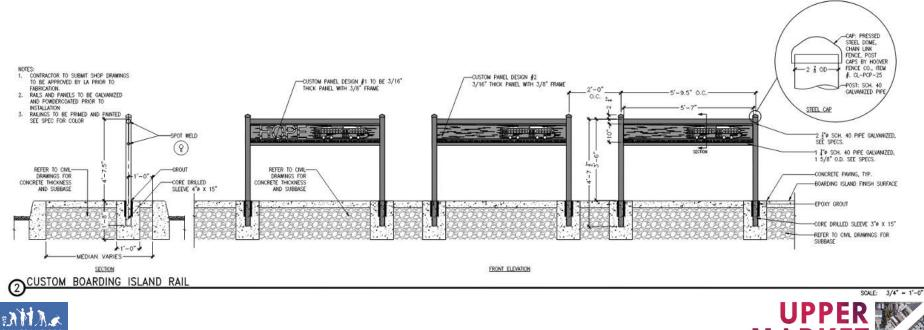
Planted median installation On Guerrero St between Market St to Duboce Ave





Custom Boarding Island Rail







CORRIDOR SAFETY IMPROVEMENTS PROJECT

Decorative Impressed Asphalt Paving



Market St/Sanchez St/15th St Intersection - Before



Market St/Sanchez St/15th St Intersection - After



Market St/Laguna St/Hermman St Intersection - Before



Market St/Laguna St/Hermman St Intersection - After





Challenges and Lessons Learned





- Stay Safe! Covid Protocol. Wear PPE.
- Traffic Control Enforce due to high multimodal usage
- Night Work Coordination with Community for least disruption
- Utility Coordination and Maintenance -Good documentation and clear communication
- Special non-standard elements Collaboration with Stakeholders





